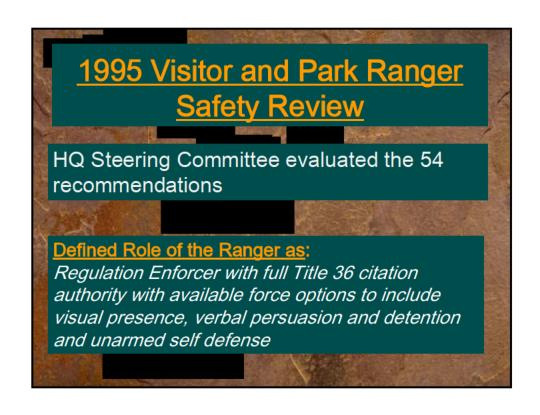
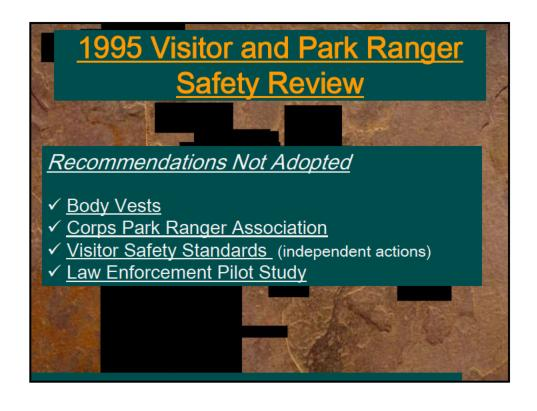



1995 Visitor and Park Ranger Safety Review • Conducted National Survey • Sponsored Manager/Ranger Conference • Audited 10 Projects • Charted Task Force - 54 Recommendations Task Force Report's Findings ✓ Inconsistent implementation of current policy 59% of the recommendations w/in policy 37% require policy change 4% require legislative authority ✓ Employees not being held accountable ✓ More training and proper equipment



1995 Visitor and Park Ranger Safety Review Response to the Report's Recommendations Iraining improvements Safe Self CD Pepper Spray authorization Ittle 36 revisions Professional Series GS-401 NRM National LE Telecommunication System access Vehicle Markings and Equipment standards

1995 Visitor and Park Ranger Safety Review Response to the Report's Recommendations ✓ NRM Gateway launch ✓ Alcohol ban assessments ✓ Separate funding line item for safety ✓ Park Facility standards ✓ LE Agreements expanded authority ✓ Reporting improvements ✓ Visitor Assistance Regulation revision ✓ Successful A-76 fight (not contract Ranger profession)





SAM AR000182-SAM AR000183

Austin, Stephen B HQ02

From:

Ensch, Michael G HQ02

Sent:

Friday, February 19, 2010 9:23 PM

To:

CDL-MSC-Operations Chiefs; CDL-District Operations Chief; CDL-NRM-MSC; CDL-NRM-

DISTRICTS; CDL-Operations-Project-Managers

Cc:

Davis, Jonathan A HQ02; Coulombe, Mary J HQ02; Austin, Stephen B HQ02; Boyd, Milt

HQ02: Stockdale, Earl H HQ02; Pike, Lloyd D HQ02

Subject:

New Federal Law Pertaining To Firearms on National Park/National Wildlife Service Lands Is

Not Applicable at USACE Projects and Facilities

All -- a new law regarding firearms on some specific federal properties takes effect next week. This is not new information for us, and we have been reviewing it for quite a while. Counsel has been fully engaged. We offer the following guidance:

- 1. Section 512 of the Credit Card Act of 2009 (Public Law 111-024) pertains to possession of firearms and allows an individual to possess an assembled or functional firearm in any unit of the National Park Service or National Wildlife Refuge System provided that the individual is not otherwise prohibited by law from possessing the firearm and the possession is in compliance with the law of the State in which the National Park/Refuge is located. This law becomes effective on 22 February 2010 on property under the jurisdiction of the National Park Service or the U.S. Fish and Wildlife Service.
- 2. Public Law 111-024 does not apply to Corps projects or facilities. The passage of this new law does not affect application of Title 36 regulations (36 C.F.R., Chapter III, Part 327, Rules and Regulations Governing Public Use of COE Water Resources Development Projects). 36 C.F.R. § 327.13(a) prohibits the possession of loaded firearms or ammunition on lands and waters administered by the Corps unless one of the exceptions in 36 C.F.R. § 327.13(a)(1)-(4) applies. The full text of 36 C.F.R. can be viewed on the NRM Gateway at: http://corpslakes.usace.army.mil/employees/visitassist/pdfs/title36.pdf.
- 3. 36 C.F.R. § 327.13 remains in full force and effect. It will continue to prohibit loaded concealed weapons on Corps properties regardless of the new law and notwithstanding any contrary provisions of State law. It remains Corps policy that we will not honor State-issued concealed weapon permits on our facilities and that District Commanders do not have discretion under 36 C.F.R. § 327.13(a)(4) to create blanket exceptions to this policy. A change of this nature to Corps regulations in 36 C.F.R. Part 327 would require formal rulemaking procedures under the Administrative Procedures Act (5 U.S.C. §§ 551-706).
- 4. It is incumbent upon us to communicate and reinforce our firearms regulation with our visitors and partners, which may include posting park entrances with "No Firearms" signs IAW the Corps sign manual (EP 310-1-6a and EP 310-1-6b) and taking other actions deemed necessary by Operations Project Managers as coordinated appropriately with other Corps elements. Information related to this matter will also be posted for public awareness on the NRM Gateway.
- 5. HQUSACE POCs for this matter are Stephen Austin, Natural Resources Manager, Operations (for Visitor Assistance policy and program administration information), 202-761-4489, stephen.b.austin@usace.army.mil; and Milt Boyd, Assistant Counsel, Office of Chief Counsel (for regulatory questions on federal lands) at 202-761-8546, Milton.W.Boyd@usace.army.mil.

Provided for your attention and appropriate action.

Mike

Michael G. Ensch, SES

Case 4:14-cv-00139-HLM Document 39-4 Filed 11/16/15 Page 17 of 21

Chief, Operations & Regulatory CoP and Lakes & Rivers Division RIT HQUSACE, CECW-LRD 441 G St, NW Rm 3E92 Washington, DC 20314

Work (202) 761-1983 Cell (703) 386-6102 SAM AR000184-SAM AR000201






Located near Cartersville, GA

Click here for information about Camping, Boating, Fishing, Hunting, Marinas & Parks.

CAMPING	BOATING
FISHING	HUNTING
MARINAS	PARKS



Allatoona Dam and Lake

2010 ALLATOONA LAKE CALENDAR OF EVEN

HOT TOPICS:



Lake Facts

Located only 30 miles from Atlanta, Georgia, Allatoona Lake is situated on the Etowah River, a tributary of the Coosa River. The serene lake and peaceful surroundings offer a respite from the rush of city living.

Allatoona Lake is one of the most frequently visited Corps of Engineers lakes in the nation.

Nearly 7 million visitors each year enjoy picnicking and swimming at our parks, camping, hunting, fishing, boating, and observing wildlife along the beautiful shoreline.

Allatoona Dam impounds run-off water from 1,110 square miles into the Lake. For an unequalled view of the dam, we recommend a visit to the Operations Project Management Office and Visitor Center which is open Monday through Friday, 8:00 AM to 4:30 PM except holidays. The Visitor Center features video exhibits and



Vehicle, ATV and dirt bike off-road operation on governmeroperty is strictly prohibited. Violators may be issued citatic subject to fines up to \$5000.

Read our Off-Road Policy

Cherokee County ATV Ordinance



Your Safety Is Our Priority

Georgia Boating Rules

Boating Safety Courses

Life Jacket Loaner Program

SAMANGEP CLAND Program

http://allatoona.sam.usace.army.mil/

Allatoona Lake Page 2 of 3

Case 4:14-cv-00139-HLM Document 39-4 Filed 11/16/15 Page 20 of 21 displays about the area's history, ranging from the time of early Indians to the gold mining and iron making days, from the Civil War up to the present. Also, to learn how the lake is harnessed for power, be sure to see the animated cutaway drawing of the dam in the Visitor Center at the Operations Project Management Office.

Geocaching has become a very popular active the area. Please visit our Geocaching policy k you place geocaches on federal property

More information:

- Interesting Facts
- History of Allatoona Lake
- Allatoona Lake's Mission & **Vision Statements**

U.S. Army Corps of Engineers Announces "C Watch" Program

Click for more information

ALLATOONA LAKE STATISTICS

Area (acres) 12,010 Length of Shoreline (miles) 270 Volume (acre-feet) 367,500

Depth of water at dam (feet) 145

General Information about

INFORMATION:

Allatoona Operations Project Management Office and Visitor Co - Directions -

Office Hours: Monday - Friday, 8 AM - 5 PM (except Federal ho **Mailing Address**

Operations Project Manager U.S. Army Corps of Engineers P.O. Box 487

Cartersville, Georgia 30120-0487

Lakeside Recreation In the **Mobile District**

Visit Mobile District Home Page

www.CorpsLakes.us

Georgia Recreation Links

Mobile District Operations Division

Lake Elevation

Phone: 770-386-0549

Generation Schedule Phone: 706-334-7213

Addresses: Corps Operated Recreation Areas

For more information, contact the Allatoona Operations Project Mana Office and Visitor Center at 678-721-6700, Monday through Friday be the hours of 8:00 AM and 5:00 PM EST.

For questions about the Allatoona Project and this site, please contact t Allatoona Webmaster at:

Web.Allatoona@usace.army.mil

Mobile District Webmaster at: Webmaster-sam@usace.army.mil

Privacy and Security Notice.

SAM AR000185

Page 3 of 3 Allatoona Lake

Case 4:14-cv-00139-HLM **Corps of Engineers Natural Resources Education Fou**

> **Corps of Engineers Natural Resources Education Foundation**

Back to Operations Division

since January 5, 2007.



Page last updated 12/18/2009